

Error-free, Easy, Fast
The New Standard for leveling at a breakthrough price



With LEICA SPRINTER

you become one of the world's fastest levelers...



Reliable Always reads the staff correctly

LEICA SPRINTER is a reliable and accurate electronic level that provides error-free measurements. Optical reading is no longer needed. Just let the electronic eye do it! The LEICA SPRINTER bar code automatically determines height and distance. There will be no more misreading and interpretation errors in reading the staff.



Simple keyboard and screen Easy to use

LEICA SPRINTER is as easy to use as a conventional level with the incredible functionality of an electronic level. You don't even need a manual to get it started. You aim and focus, measure with one key press and the data is displayed almost instantly. The LEICA SPRINTER saves training costs. You will have the shortest possible learning curve.



Fast and affordable Great value for money

Compared to a conventional level, LEICA SPRINTER's effortless, fast (<3 seconds) measurements could save up to 50% of your valuable time. The electronic level enhances your productivity. No more wasting of time and materials for you and your crew. And all this for an incredible price.



Onboard memory and RS232 interface

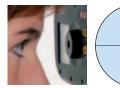
Easy data management

With its advanced electronics the LEICA SPRINTER avoids transcription and computation errors.

All measurements can be viewed and deleted on board. With LEICA SPRINTER 100M/200M, data can be stored and transferred to an external data collector or your personal computer. The field-to-finish process is greatly simplified.



Aim and focus







Measure



Error-Free - Easy to Use - Fast - Reliable - Robu



Join the New Standard



Tilt warning sensor Keeps you on the level

LEICA SPRINTER is designed for users with all skill levels. It includes many error reducing functions, even recognizing whether the staff is inverted or upright. The in-built tilt sensor prevents the system from measuring if the user operates outside the compensator range. You always measure error-free!



Waterproof IPX5 Works when you do

The LEICA SPRINTER is completely at home on rough and tough construction sites. You can leave it in the sun or out in the rain. It operates in very low light conditions, even with only 20 lux. You can now work under dim streetlights, in tunnels, indoor and even in the dark with a simple torch or flash light. The LEICA SPRINTER performs when you do.



All leveling any time any place

You can do it. Error-free!

Use LEICA SPRINTER to accelerate your leveling productivity in:

- Building Construction
- Road Construction
- Civil Engineering
- Topography and Cadastral **Applications**
- Agriculture
- Architecture
- Landscaping
- Dimensional control
- Mining and Quarrying
- Tunnelina
- Anywhere else vou need to level error free and fast



Result displayed



No need to perform any calculations. The LEICA SPRINTER automatically and immediately provides:

- Reduced levels
- Height differences

...You can't get that using an auto level!

And with these added value functions, such as

- Continuous tracking mode
- Inverse Staff measuring mode
- Onboard adjustment program
- Auto Off Power saving mode
- Alpha/numeric input function

...You profit even more!

st – Accurate – Affordable


























Up to 50% increase in productivity compared to a conventional level.

Example*:	Conventional Level	LEICA SPRINTER
Measuring tasks performed		
per month	20	20
Time needed for task	3 hours	1.5 hours
Number of people needed		
for the task	2	2
Total time required per month	120 hours	60 hours

In one month your savings with LEICA SPRINTER 100/200 is 60 hours of labour, thus you increase productivity by 50%.

* (Basic assumption that time taken per task by a conventional level is two times that of LEICA SPRINTER 100/200 or more)

Added features in "M" versions with data capture and on board computations will easily increase your productivity by 70% or more.

LEICA SPRINTER Performance Overview

Technical Data	LEICA SPRINTER 100/100M	LEICA SPRINTER 200/200M
Height Accuracy		
Electronic Measurements	Standard deviation height measurement per	
with LEICA SPRINTER	1 km double run (ISO 17123-2)	
aluminium staff	2.0 mm 1.5 mm	
Distance Accuracy		
Electronic Measurements		
with LEICA SPRINTER	Standard deviation distance measurement	
aluminium staff	10 mm for D ≤10 m and (Distance in m × 0.001) for D >10 m	
Range		
Electronic Measurements	2 m – 80 m (from 0.5 m – optical)	
Measuring Modes	Single and tracking	
Time for Single Measurement	<3 sec*	
Compensator	Magnetic Damping	
Working Range	±10′	
Setting Accuracy	0.8"	
Measuring Programs	Measure, Measure & Record (M version),	
	Staff height and distance, Height difference with RL input,	
	Adjustment	
Data Storage		
Internal Memory	500 measurements (M version only)	
Online Operations	GSI format via RS232 (M version only)	
System Capability	Auto recognition of inverted or normal staff	
	Auto Off battery	saving function
	Units (m/int	ft/US ft1/8 in)
	On board Data Management/H	landling capability (M version)
Sensitivity in measuring	Visible light, artificial light, dim conditions at 20 lux	
Environmental Conditions	nvironmental Conditions	
Dust/Water	IP55	
Power Supply	AA dry cells (4×LR6/AA/AM3 1.5 V)	
Weight	<2.5 kg	


Equipment list:	
LEICA SPRINTER	1
Carrying Case	1
Adjusting pin	1
Instruction manual	1
Quick Guide	1
AA size dry cells	4
Measuring Staff	1
RS232 cable	1
(LEICA SPRINTER 100M/200N	/1)

4
1
1
1

LEICA SPRINTER – The ultimate Electronic Construction Level

Excellent Service and Support

The LEICA SPRINTER is supported by our world-wide network of Leica service centers and authorized dealers. Service and support is always nearby should you need it. All Leica Geosystems customers can enjoy the reassurance of world class support and service, carried out promptly, by experienced, well-trained personnel.





Total Quality Management Our commitment to total customer satisfaction

Ask your local Leica Geosystems dealer for more information about our TQM program.









Tough construction tools

Leica Geosystems offers complete solutions for the construction market. Total stations, automatic levels, construction lasers, accessories and more. Ask your dealer for more information.

Your Dealer:



Leica Geosystems AG CH-9435 Heerbrugg (Switzerland) www.leica-geosystems.com

^{*} For range up to 80 m performed under normal light conditions